

















# /2 Autumn Homework-Which is the safest route to school?





Choose one of these projects related to our topic. You can complete it with family members. It needs to be completed and handed in by 14th October.





#### Project 1-What kind of house do you live in?



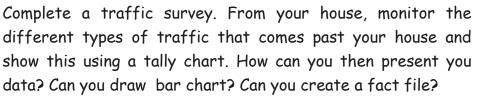
Research into the different types of houses. Draw your own house or make a model of it. Then label it. Does it have stairs? Is it detached? Is it a flat? Is it semidetached?





### **Project 2-What type of traffic comes through your road?**









## Project 3-Draw a map of a route around Bulwell.



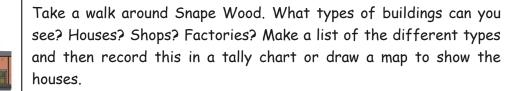
Draw a map of your route to school. What do you pass. Label things like, shops, houses, fields. You could write instructions of how to follow your map.





#### **Project 4-** What types of buildings are found in Snap Wood?







twinkl.co.uk



































# Here are some resources to help you...





Houses and homes I The School Run

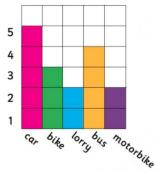
KS1 Buildings | Types of Houses (educationquizzes.com)

What fieldwork can we do in the local area? - BBC Bitesize



BBC Geography - Fieldwork - YouTube

What are maps? - BBC Bitesize







	Vehicles on the road	Number of vehicles
	Car	JHY
	Bike	III
	Lorry	II.
	Bus	IIII
	Motorbike	II .



























cottage



bungalow



flats



caravan



